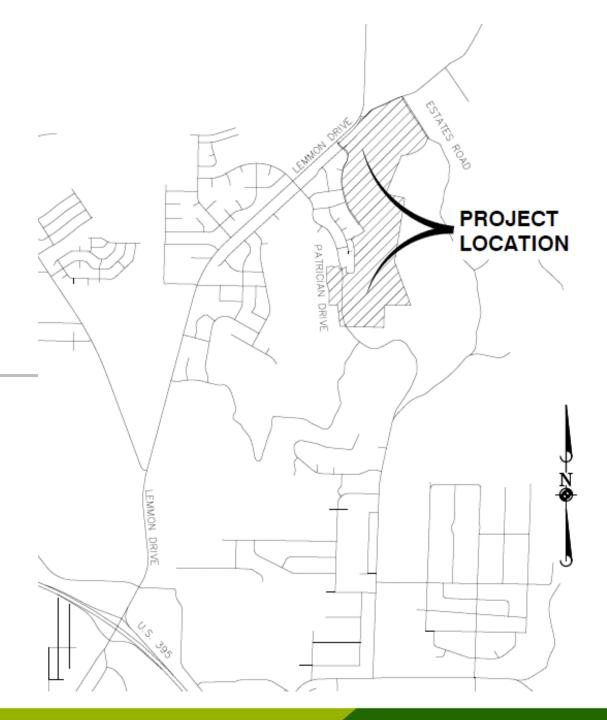


PROJECT LOCATION

Southern terminus of Patrician Drive

Within the Sierra Vista Tentative Map area (WTM18-0001)





Sierra Vista Tentative Map (WRM18-0001) was approved on March 6, 2018.

BACKGROUND

Approval for a 206-lot single family residential, common open space subdivision.

Civil Improvement Plans have been prepared.

The applicant is working towards approval of a Final Map for Sierra Vista Phase 1 (WFNLMP22-0001).



LAND USE



MASTER PLAN
Suburban Residential,
Rural

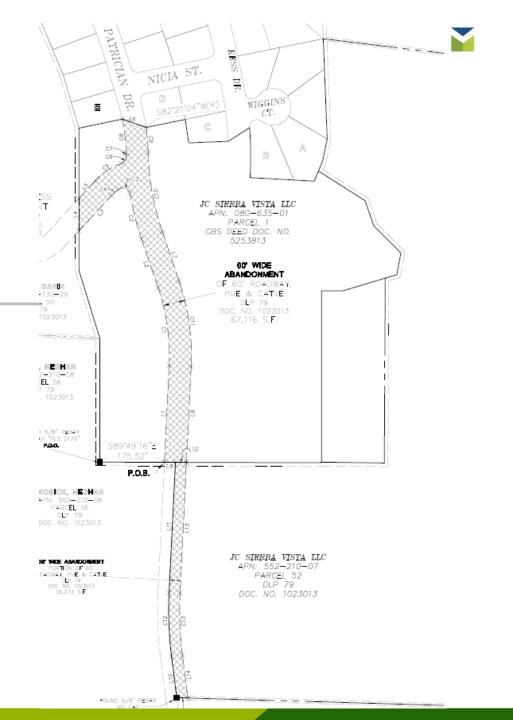


ZONING
Medium Density
Suburban, General Rural

APPLICATION REQUEST-

Abandonment of a roadway, public utility, and cable TV easement

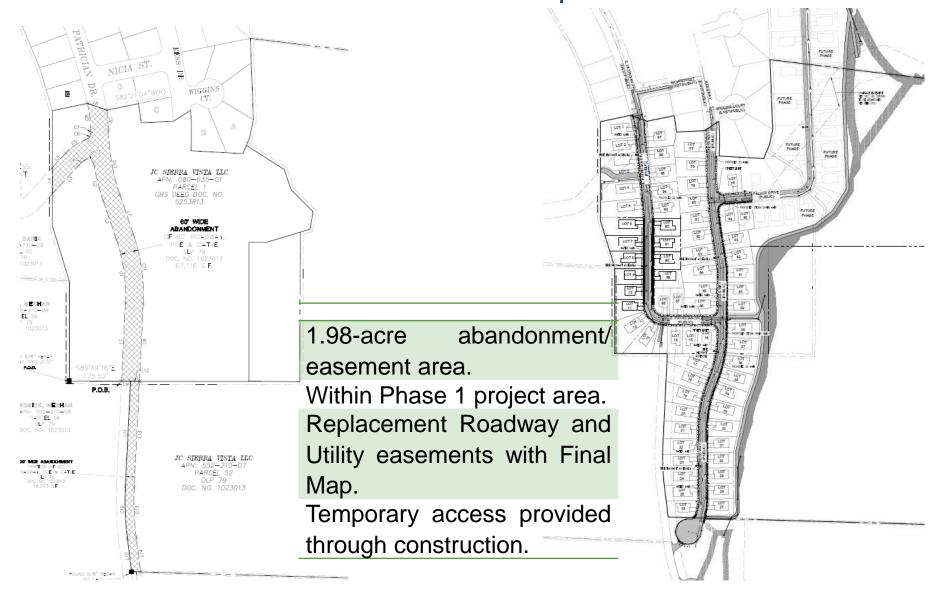
WAB23-0005





Area of Abandonment

Replacement Easement

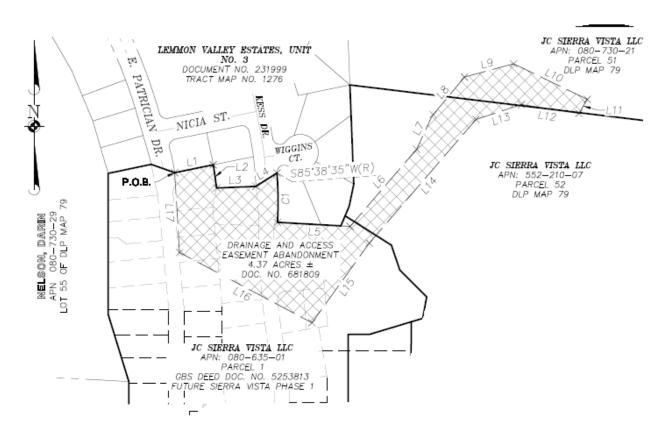




APPLICATION REQUEST-

Abandonment of a drainage and slope easement

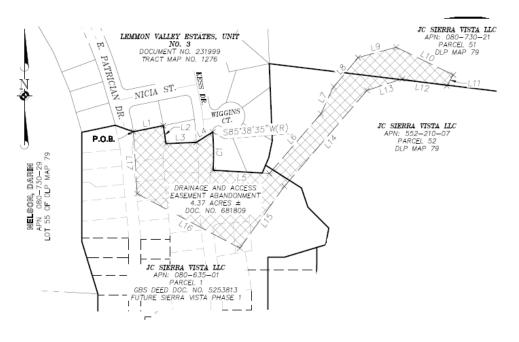
WAB23-0006

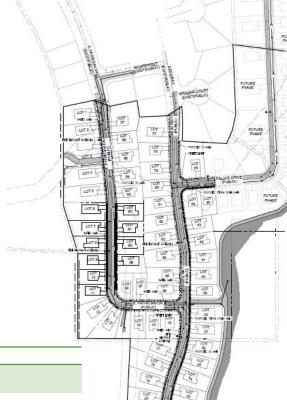




Area of Abandonment

Replacement Easement






4.37-acre abandonment/ easement area.

Existing easement is for improvements that were never constructed.

Separate easement will allow for required, approved drainage facilities.

Approved plans exceed the minimum storm water detention required by code.



Q&A

